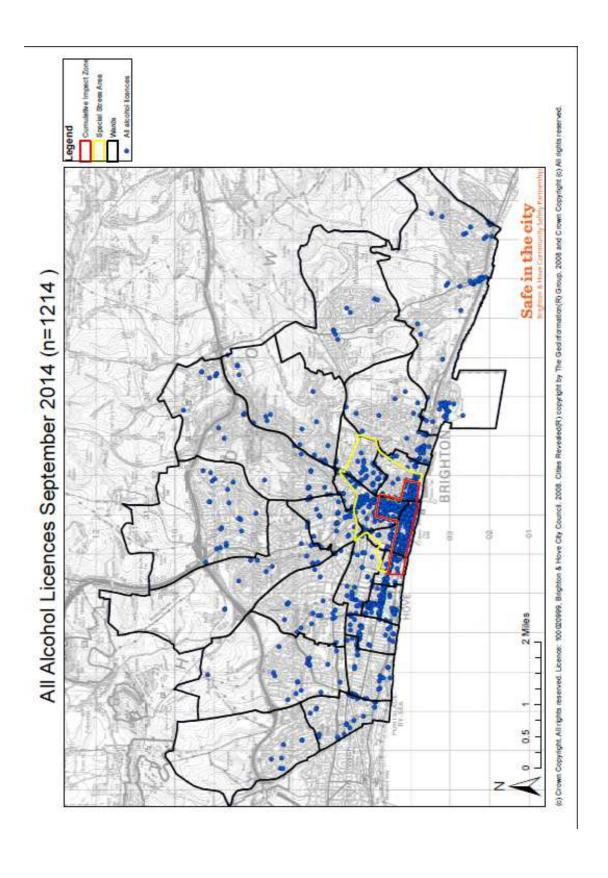
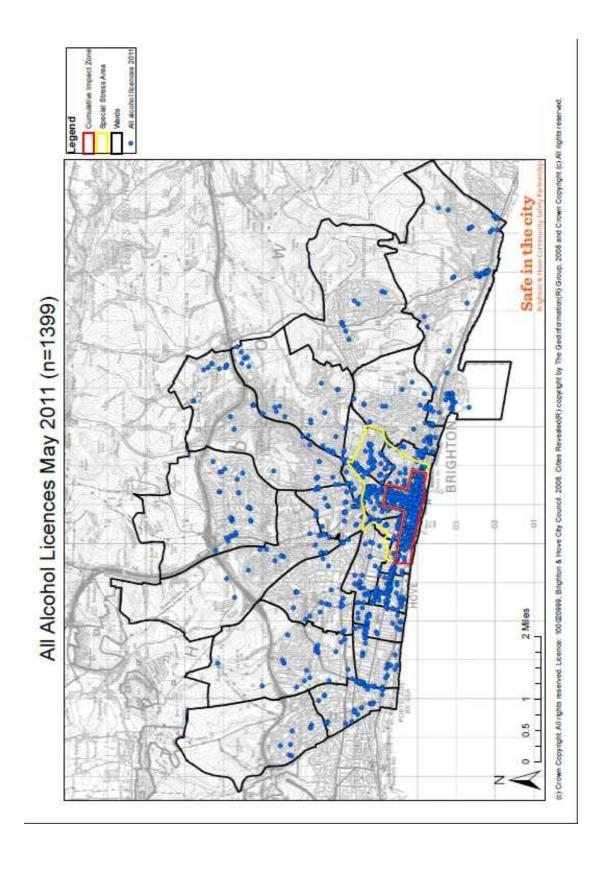
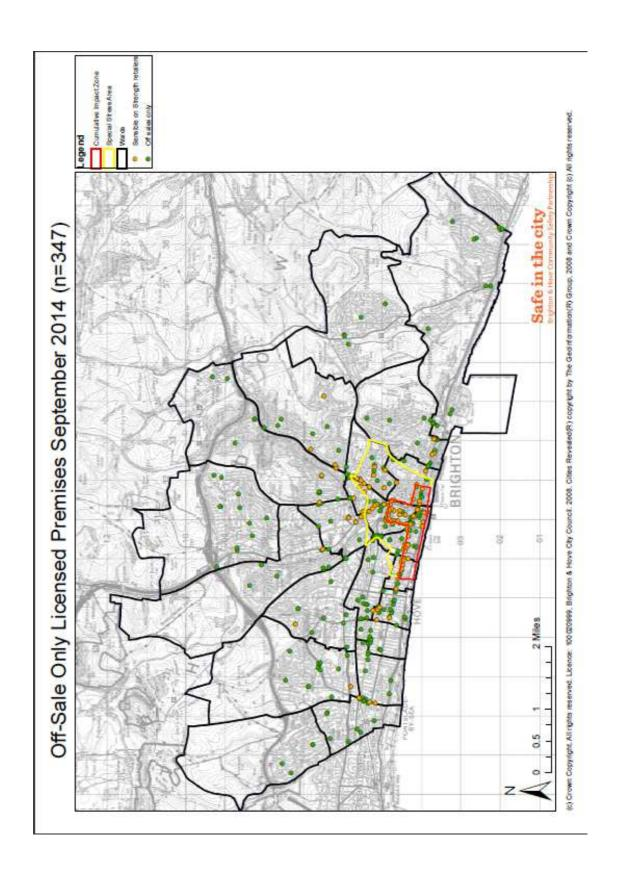
## Appendix F

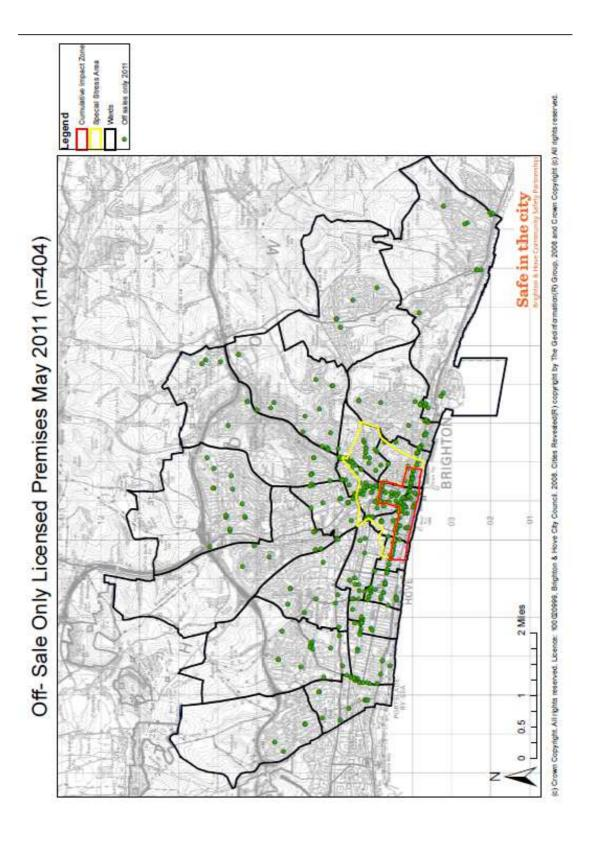
## Public Health and Community Safety Team analysis maps:

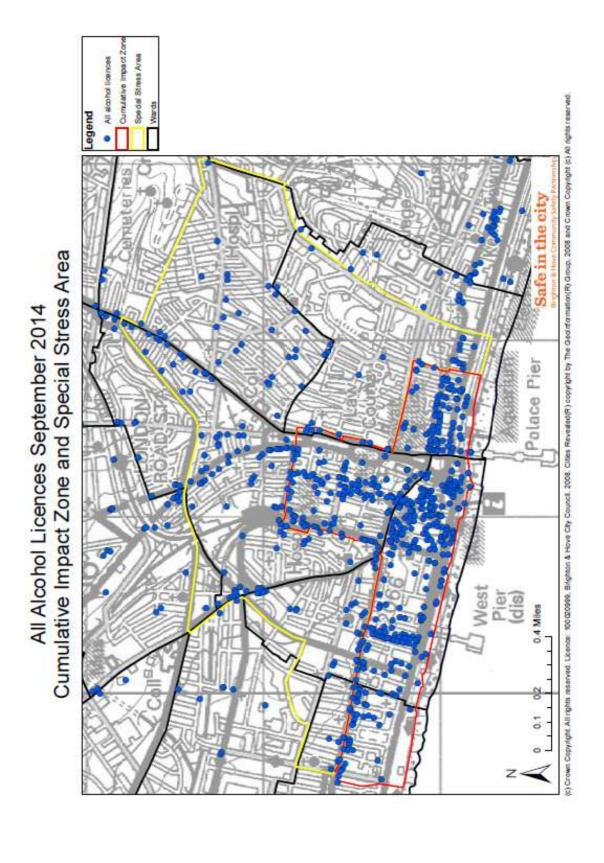
- 1. All Alcohol Licences 2014 CIZ/SSA and citywide
- 2. All Alcohol Licences 2011 CIZ/SSA and citywide
- 3. Off-sale Only Licensed Premises 2014 CIZ/SSA and citywide
- 4. Off-sale Only Licensed Premises 2011 CIZ/SSA and citywide
- 5. All Alcohol Licences 2014 CIZ/SSA
- 6. 2010/11 and 2013/14 noise maps
- 7. Police Recorded Violent Crime Hotspot 2014-15
- 8. Police Recorded Alcohol Related incidents 2013-14
- 9. Police Recorded Violent Crime Hotspot 2010-11
- 10. Police Recorded Alcohol Related incidents 2009-10
- 11. Treatment Centres (band 2 & 3 Accommodation), off licences & SoS 2014
- 12. Number of alcohol related ambulance call-outs in 2013-14
- 13. Number of off-licences per ward, also showing treatment centres and band 2 and 3 accommodation

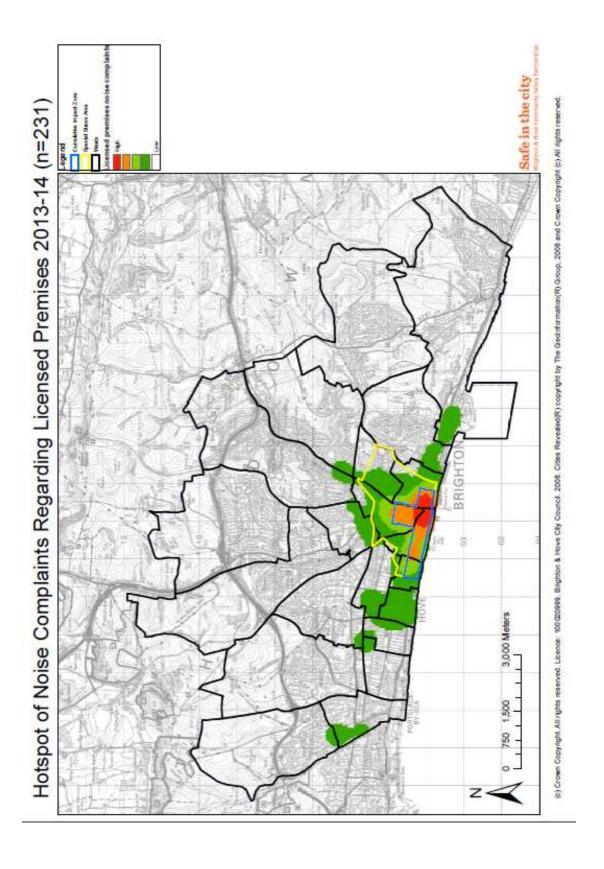


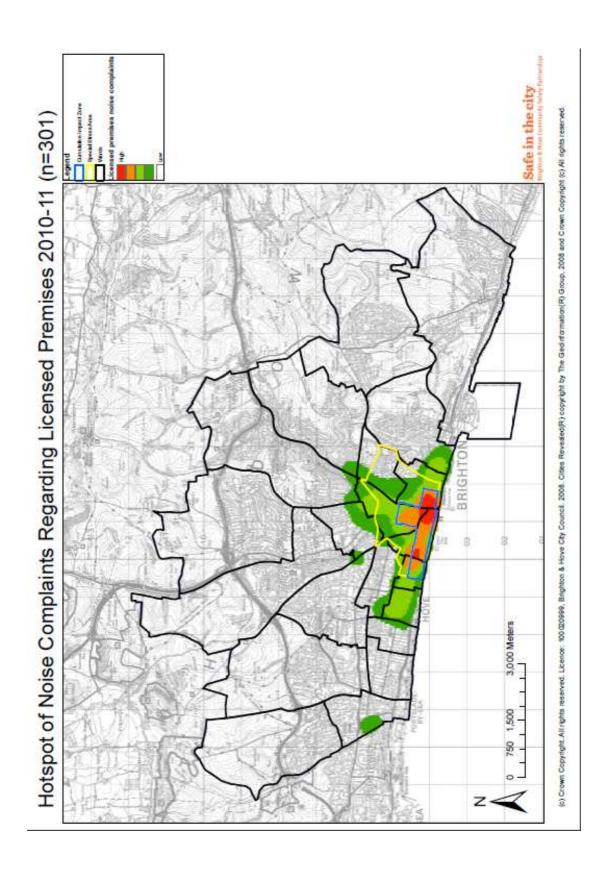


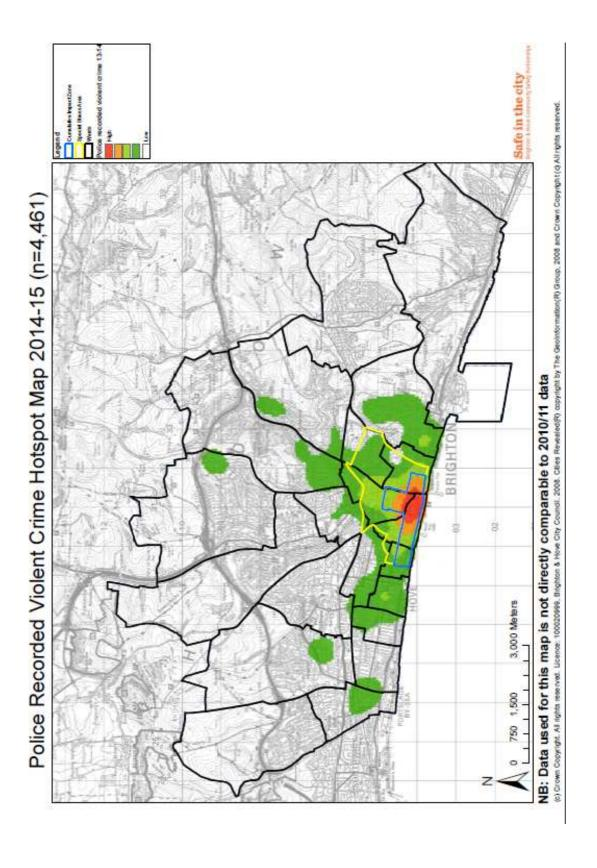


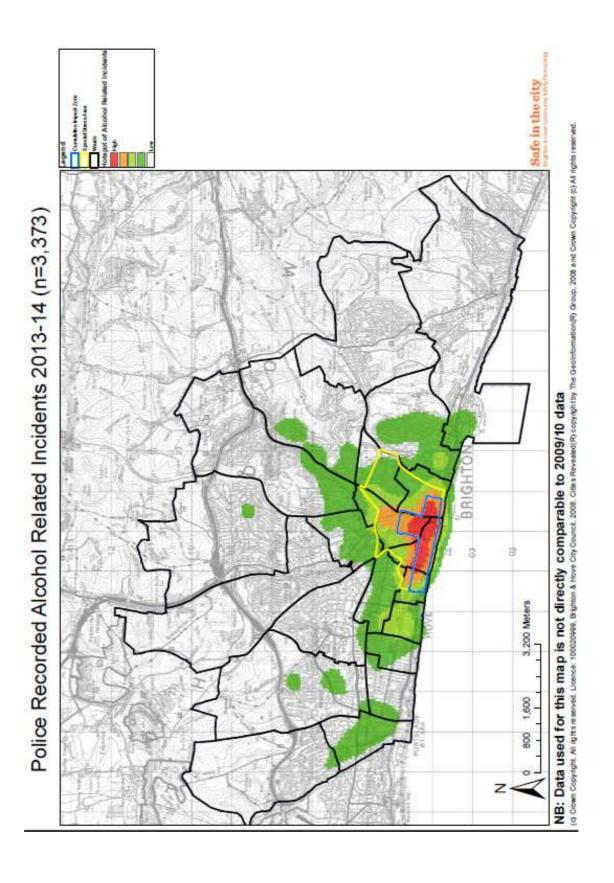


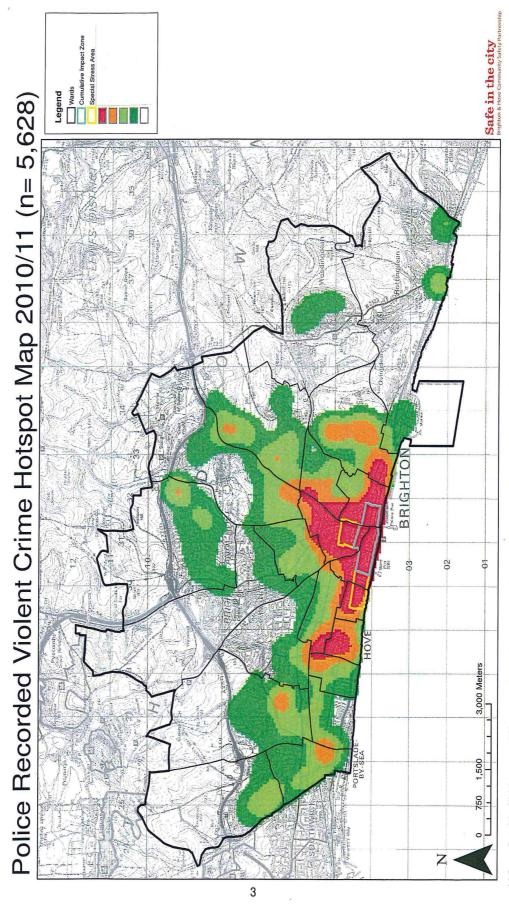




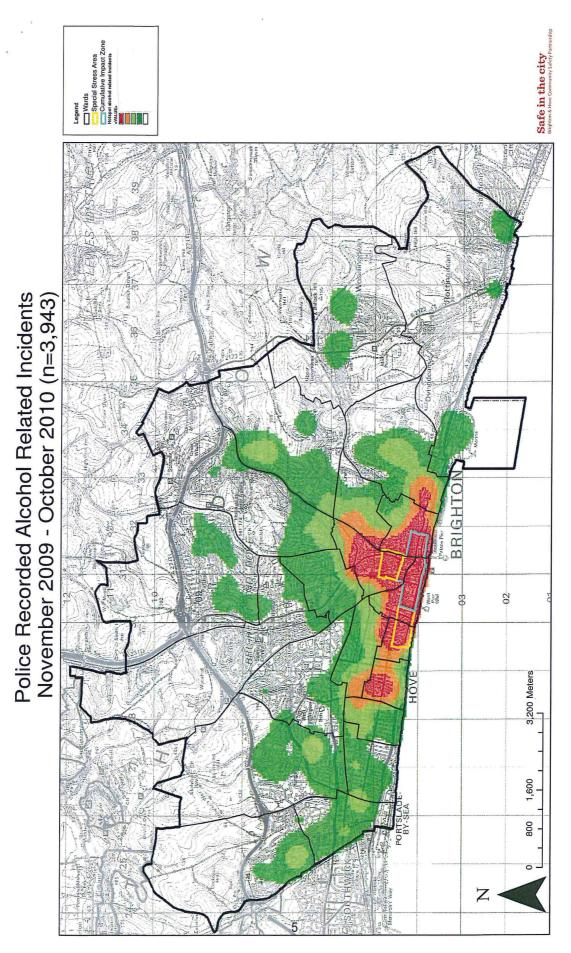




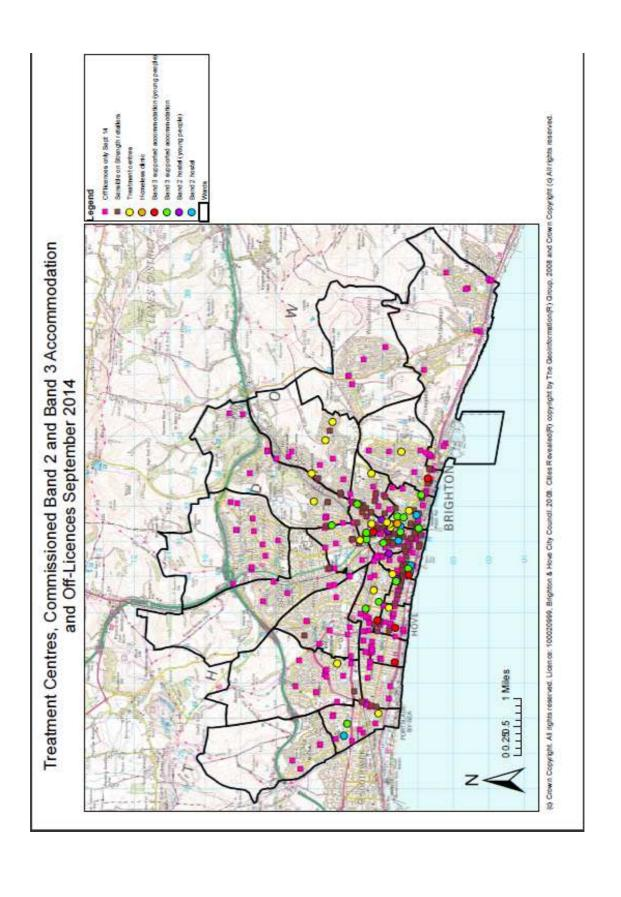




(c) Crown Copyright. All rights reserved. Licence: 100020999, Brighton & Hove City Council. 2008. Cities Revealed(R) copyright by The GeoInformation(R) Group, 2008 and Crown Copyright (c) All rights reserved.



(c) Crown Copyright. All rights reserved. Licence: 100020999, Brighton & Hove City Council. 2008. Cities Revealed(R) copyright by The GeoInformation(R) Group, 2008 and Crown Copyright (c) All rights reserved.



No. at cohol related call-outs
685
83.277
41.82
16.40 (c) Crown Copyright All rights reserved. Licence: 1000209999, Bidgitton & Hove City Councit, 2008. Cities Revealed (P) copyright by The Georiformation (P) Grown Copyright (s) All rights reserved. Alcohol related ambulance call-outs by LSOA 2013-14 3,000 Meters 0 750 1,500

